

Hills of Gold Wind Farm (SSD-9679)

DAY 1 – Part A

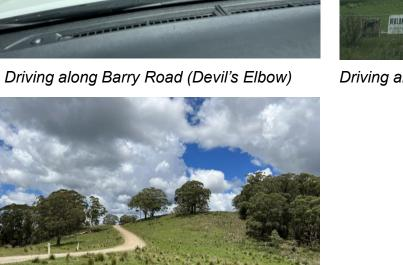
Location 1

Location 2

Northern site access

Barry Road and Morrisons Gap Road





View at the northern site access



Driving along Morrison's Gap Road



Hills of Gold Wind Farm (SSD-9679)

DAY 1 – Part A

**Location 3** 

Eastern ridgeline – north



View west from the eastern ridgeline - north



Driving along the eastern ridgeline - north

Location 4
Wind turbine 58



View west from proposed location of WTG58



Hills of Gold Wind Farm (SSD-9679)

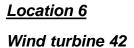
DAY 1 - Part A

Location 5

Eastern ridgeline – south



View west from the eastern ridgeline - south



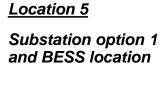


View west from proposed location of WTG42

<u>Location 7</u> Transverse Track



View west along the Transverse Track





View north from proposed substation BESS



Hills of Gold Wind Farm (SSD-9679)

DAY 1 - Part B

Location 1

OSOM transport route



View along Innes Street / Herron Street North

Location 2 & 3

Main site access – options A & B



View along Crawney Road near main site access

Location 4

Western access track



View of location prior to western access track

#### Location 5

Substation option 2 location



View northeast from substation option 2



Hills of Gold Wind Farm (SSD-9679)

DAY 2 - Part C

Location 1

Switching station



View of existing 330kV transmission line

#### Location 2

Project transmission line viewpoint



View towards the project's proposed transmission line