

New South Wales Government

Independent Planning Commission

RECORD OF SITE INSPECTION

SITE INSPECTION NOTES		
Project:	34 Flood Street, Bondi – Heritage Listing Advice	
Meeting Location:	The Project Site and surrounding area	
Date:	Tuesday 20 February 2024	
Time:	2:30pm – 3:15pm	
ATTENDEES		
Commissioners:	Terry Bailey	Panel Chair
Office of the IPC:	Samantha McLean	Execuitve Director
	Tahlia Sexton	A/ Principal Case Manager
Applicant:	Matthew Lennartz	Execuitve Manager – Planning and Government, Meriton Group
	Ashna Aggarwal	Town Planner, Meriton Group
	Dr MacLaren North	Chief Operations Officer, Extent Heritage
LOCATIONS AND KEY OBSERVATIONS		

1) Flood Street Frontage

- Panel Chair and OIPC staff met with the Applicant outside the Site
- Opening statement by Panel Chair
- Observed interface between Synagogue and education buildings
- Observed adjoining buildings
- Observed blast wall

2) Access Driveway

- Discussed alterations to windows
- Observed access driveway
- Observed roof

3) Internal

- Observed foyer, internal rooms and stairways
- Discussed window glazing

4) Rooftop

- Observed roof from above
- Discussed roof re-membraning
- Observed window locations where covered

5) Synagogue

- Observed internal furniture
- Discussed additions including air conditioning, lighting and flooring
- Observed windows from the inside

6) Classrooms

- Observed alterations to windows
- Observed interface between Synagogue and education building
- Discussed current uses of classrooms

7) Ancillary Building

- Discussed building was a Seidler building
- Observed extension to the building
- Discussed that there is no history of heritage considerations for the ancillary building
- 8) Our Big Kitchen
 - Observed rear of building and additions to the façade including kitchen space
 - Discussed use of kitchen with Rabbi



New South Wales Government

Independent Planning Commission

RECORD OF SITE INSPECTION

- Observed the interior of kitchen

9) Access Driveway

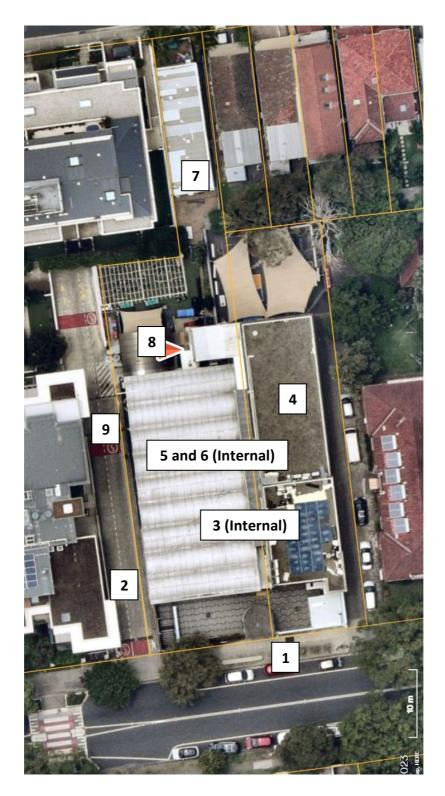
- Returned to access driveway to observe façade
- Discussed reconfiguration of windows

Meeting closed at: 3:15pm



New South Wales Government Independent Planning Commission

SITE INSPECTION MAP





RECORD OF SITE INSPECTION

SITE INSPECTION PHOTOS

Image 1 – Flood Street Frontage





RECORD OF SITE INSPECTION


Image 2 – Access Driveway – Northern Façade





RECORD OF SITE INSPECTION

Image 3 – Internal Foyer





RECORD OF SITE INSPECTION

Image 4 – Roof from above





New South Wales Government Independent Planning Commission


Image 5 – Side of roof at interface between Synagogue and Education buildings





New South Wales Government Independent Planning Commission


Image 6 – Interior of Synagogue





RECORD OF SITE INSPECTION


Image 7 – Classroom





RECORD OF SITE INSPECTION

Image 8 – Ancillary building





New South Wales Government Independent Planning Commission

Image 9 – One Big Kitchen





RECORD OF SITE INSPECTION

Image 10 – Access Driveway – windows on Northern Facade

