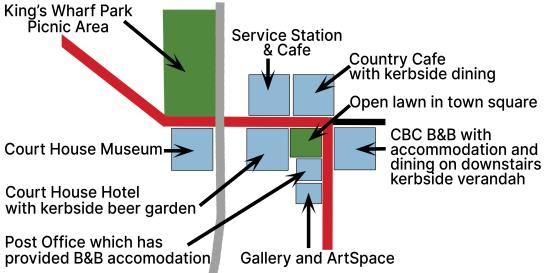
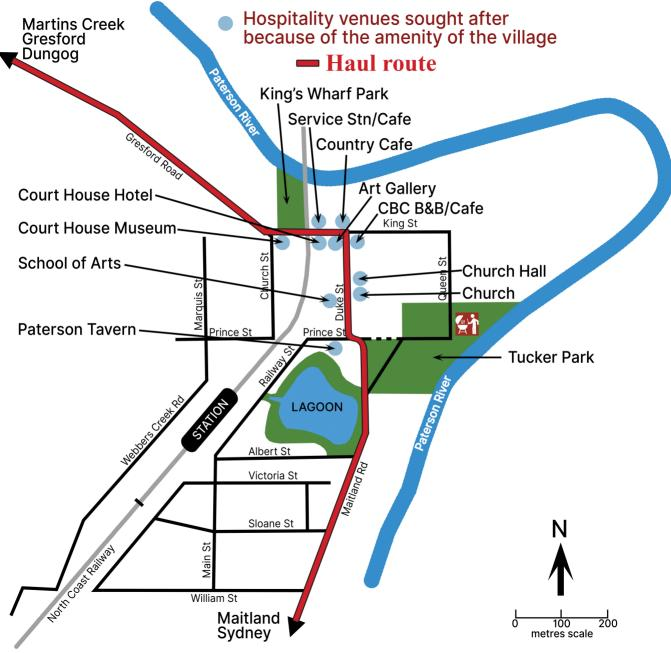
PATERSON HOSPITALITY VENUES & TOWN SQUARE — Haul route



PATERSON HERITAGE-RELATED AMENITY





Former Royal Oak Inn 1840s. It once served as CBC Bank until the bank was built across the street in 1902.

Former Royal Oak Inn

St Paul's Church of England 1845. Its graveyard contains many notable families and veterans of the Napoleonic Wars. Adjacent is the Sunday School Hall 1896.



St Paul's Church of England

Paterson School of Arts 1935, ever popular hall for community functions and in early days was the venue for movies and billiards.



Paterson School of Arts



Paterson Post Office 1885, also served as the Telegraph Office, telegraph arriving in 1874.

aterson Post Office

Paterson Country Cafe has long been a focal point of Paterson. Earlier it was a tailor's, boot maker's and general store.

Paterson Service Station has added a cafe and gift shop to its business in recent years.





Paterson County Cafe

Service Station/Cafe



Paterson Court House Hote

Paterson Court House Hotel 1876. It began in 1864 as the Cricketers' Arms down on the river flats and was rebuilt here after a flood in 1875. Next door is the former School of Arts Hall 1868, now a private residence.

King's Wharf Park was developed and named in the late 1900s by the Rotary Club of Paterson. Government Wharf was a few metres downstream from the rail bridge. Sailing boats and steamships loaded and unloaded there from the 1830s to the 1950s. They were the lifeblood of the Paterson Valley, taking fruit, vegetables, hay, milk, cream and wine to market and bringing back household goods and commercial supplies such as beer for the hotels.

Opposite the former Presbyterian Church 1840 is the former Paterson Bakehouse and Bakery. To the north is the commercial road area.


Paterson Court House (now a rural museum) and Police Station built in 1858 and extended in 1863. Mary Ann Bugg, the partner of notorious bushranger Captain Thunderbolt, was tried here for theft in 1867. Adjacent is the Police Station and residence from 1882.

Former Paterson Primary School 1877, now a private residence.



Former Primary School

Church Street. No.10 is the former Oddfellows 17 Hall 1865, now a private residence. No.12 c1864 was a boarding house, then store, private residence and first office of Tocal College. Behind is an air raid shelter constructed during WWII for school children in case of enemy attack on the railway bridge. To the south is St Columba Catholic Church 1884.







This project is a joint initiative of the Rotary Club of Paterson Inc. and Paterson Historical Society Inc.



New South Wales



Paterson Court House Museum

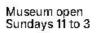
Nestled on the banks of the Paterson River, the historic village of Paterson invites you to step back in time. These banks were originally blanketed in a cedar forest and the region was the ancestral home of the Wonnarua, Gringai and Worimi people for thousands of years. From 1804 convict gangs cut cedar logs from here and floated them downriver to Newcastle. Permanent European occupation began along the river in 1812 between Tocal and Woodville. The first land grant was in 1818 and the town of Paterson was surveyed and gazetted in 1833. European occupation quickly spread and Paterson became the centre of activity in the Paterson Valley. A further subdivision in 1840 formed the southern part of the village and in 1885 Paterson was proclaimed a town

Paterson prospered as a district centre of law and river trade until the early 1900s when the railway and improved roads and motor transport brought increased competition from other centres. Today Paterson is again a vibrant town, the gateway to the upper Paterson and Williams Valleys and the **Barrington Tops**.

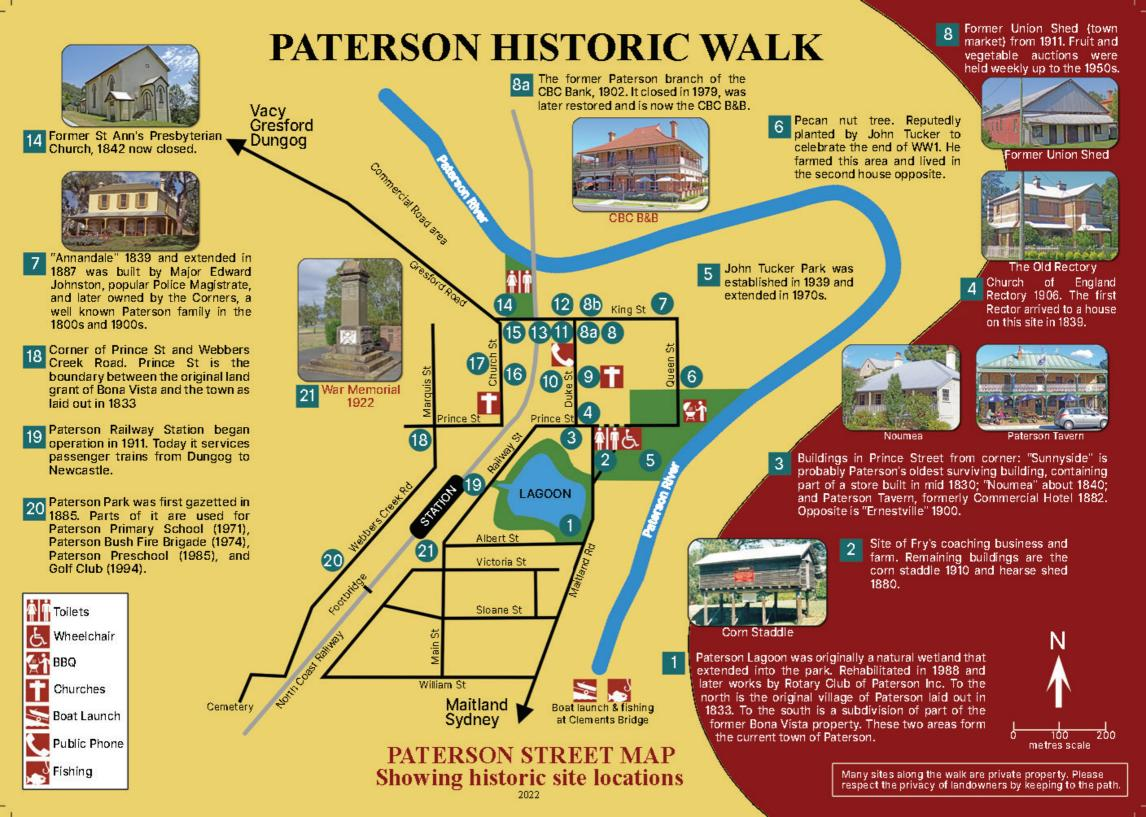


self-guided town walk free on your phone









PATERSON HERITAGE SITES

