

RECORD OF SITE INSPECTION AND LOCALITY TOUR

SITE INSPECTION AND LOCALITY TOUR NOTES		
Project:	Bowmans Creek Wind Farm (SSD 10315)	
Meeting location:	Site inspection: intersection of Bowmans Creek Road and Old Goorangoola Road, Goorangoola	
Date:	Site inspection: Wednesday 6 December 2023	
	Locality tour: Wednesday 6 December 2023 and Thursday 7 December 2023	
Time:	Site inspection: 2.00pm to 5.00pm, Wednesday 6 December 2023	
	Locality tour: 5.00pm-5.30pm Wednesday 6 December 2023, and 8.30am to 12.00pm, Thursday 7 December 2023	
SITE INSPECTION A	TTENDEES	
Commissioners:	Professor Alice Clark	Panel Chair
	Mr Adrian Pilton	
	Mr Richard Pearson	
Office of the IPC:	Brad James	Principal Case Manager
	Oliver Cope	A/Senior Planning Officer
Applicant:	Martin Poole	Head of Development, Ark Energy
	Rebecca Riggs	Project Manager, Ark Energy
Council observers:	Sharon Pope	Director Environment and Planning, Muswellbrook Shire Council
	Paul Smith	Senior Environmental Planner, Upper Hunter Shire Council
Landowners:	Greg Ball	Project landholder
	Leonie Ball	Project landholder
	lan Bower	Project landholder
	Daryl Bower	Project landholder

LOCATIONS AND KEY OBSERVATIONS

Site Inspection

1) Meeting point: intersection of Bowmans Creek Road and Old Goorangoola Road, Goorangoola

- Opening statement by Panel Chair.
- Introductions and short overview of the Site Inspection schedule.

2) Substation and existing meteorological mast

- The Commission travelled via Bowmans Creek Road and the proposed access track for the project to the indicative location of the substation and one of the proposed batching plants. The Commission viewed the existing meteorological mast, adjacent to the indicative location of turbine 18, and the indicative location of turbine 72. The Commission also viewed the indicative locations of turbines 9 and 19 to the south.
- The Applicant referenced a South Australian case study about aerial firefighting and noted that they would provide the Commission with a copy – the Commission has since viewed the AFAC's 'Wind Farms and Bushfire Operations' guideline, 25 October 2028 (publicly available).
- The Applicant advised that the turbines are proposed in an industry standard colour in a non-reflective finish.
- From this location the Panel observed the indicative location of turbines forming part of the north-eastern cluster.

3) Batching plant

• The Commission travelled via Bowmans Creek Road, Albano Road and the proposed access track to the proposed location of the main batching plant. The Commission looked towards the indicative locations of turbines 26, 28, 27 to the west and south-west, and turbines 29 and 30 to the west and north-west.

Site Inspection ended at: 5.00pm, Wednesday 6 December 2023



New South Wales Government

RECORD OF SITE INSPECTION AND LOCALITY TOUR

Locality Tour

Wednesday 6 December 2023, 5.00pm-5.30pm

- 1) Receiver S17-2, 484 Bowmans Creek Road, Bowmans Creek
 - The Commission viewed the project site from Receiver S17-2.
 - The Commission viewed the indicative locations of turbines 8 and 26 from the front garden of the property, and discussed potential visual impact mitigation measures, construction and noise impacts, and prior consultation that the property owner had undergone with the Applicant.

Thursday 7 December 2023, 8.30am-12.00pm

2) Receiver G17-1, 816 Muscle Creek Road, Muscle Creek

- The Commission viewed the project site from Receiver G17-1.
- The Commission viewed the indicative locations of turbines 64, 68, 67 and 66 from the property, and discussed potential visual impact mitigation measures, and prior consultation that the property owners had undergone with the Applicant. The Commission also discussed the Department's recommendation for removal of turbines 64 and 68 and the potential for micro-siting with the landholders. The Commission viewed two height poles that the property owners had set up as a reference for potential mitigation visual screenings.
- On exiting the property, the Commission viewed the project site from a stop adjacent to the front gate of Receiver G17-1 and looked towards the indicative locations of the south-west turbine cluster. The Commission also looked towards the neighbouring property at 819 Muscle Creek Road, Muscle Creek while at this stop and viewed the property en route to Stop 3.
- 3) Receiver H11-1, 1702 Sandy Creek Road, McCullys Gap
 - The Commission viewed the project site from Receiver H11-1.
 - The Commission viewed the indicative locations of the north-west turbine cluster from the property, and discussed potential visual impact mitigation measures, bushfire risk, amenity impacts, and prior consultation that the property owner had undergone with the Applicant in relation to its two properties (Receivers H11-1 and H12-3).
 - The property owner also pointed out the location of its neighbours at 1785 and 1662 Sandy Creek Road. McCullys Gap, and discussed the impacts of the project on these neighbouring properties with the Commission.

1662 Sandy Creek Road, McCullys Gap 4)

- The Commission viewed the project site from a stop adjacent to 1662 Sandy Creek Road, McCullys Gap.
- The Commission looked towards the project site, including the approximate locations of the north-west turbine cluster, and viewed 1662 Sandy Creek Road as it drove past on its way to Stop 5.

Receiver T6-9, 150 Studleigh Road, Davis Creek 5)

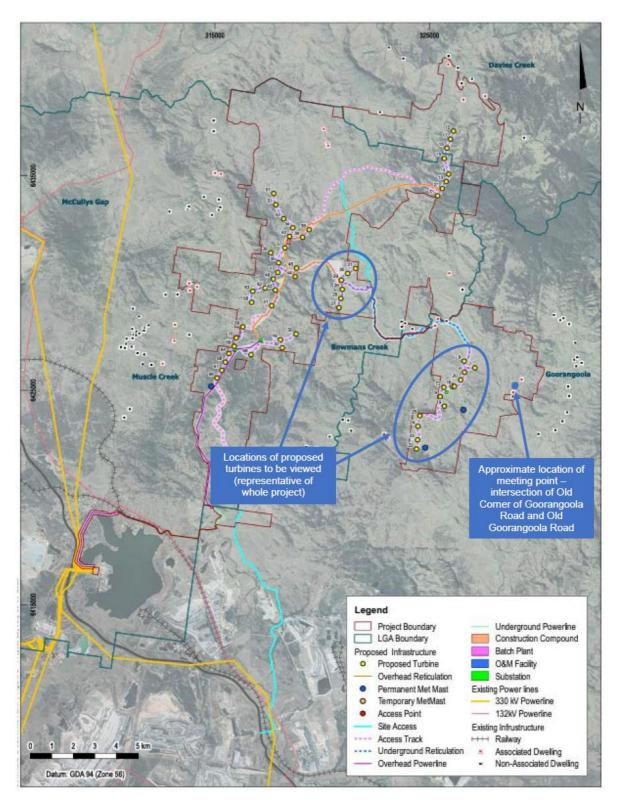
- The Commission viewed the project site from Receiver T6-9.
- The Commission viewed the indicative locations of turbines 12, 14, 15, 16 and 17 from the property, and discussed (with a neighbour as the property owners were not present) potential visual impact mitigation measures, amenity impacts (including to a dwelling entitlement), and prior consultation that the property owners had undergone with the Applicant.

Locality Tour ended at: 12.00pm. Thursday 7 December 2023



RECORD OF SITE INSPECTION AND LOCALITY TOUR

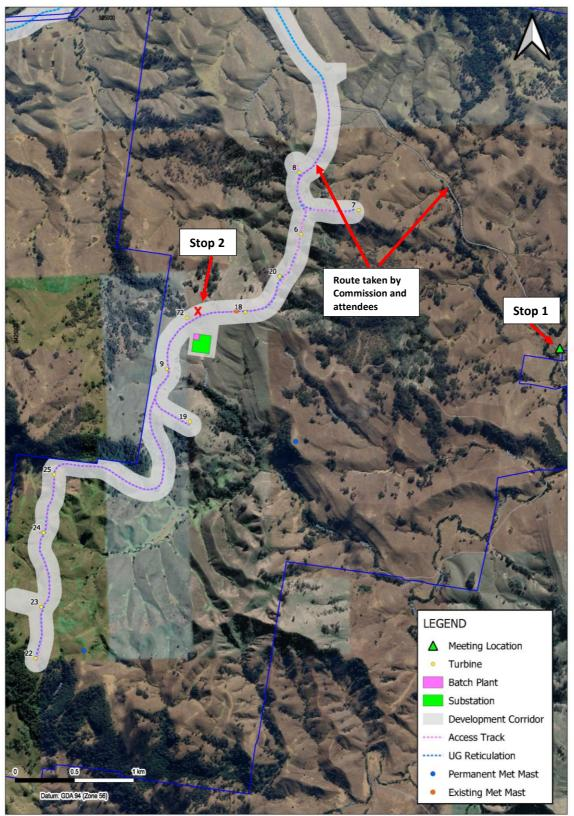
SITE INSPECTION MAPS



Office of the Independent Planning Commission NSW Phone (02) 9383 2100 | Fax (02) 9383 2133 Email: ipcn@ipcn.nsw.gov.au



RECORD OF SITE INSPECTION AND LOCALITY TOUR

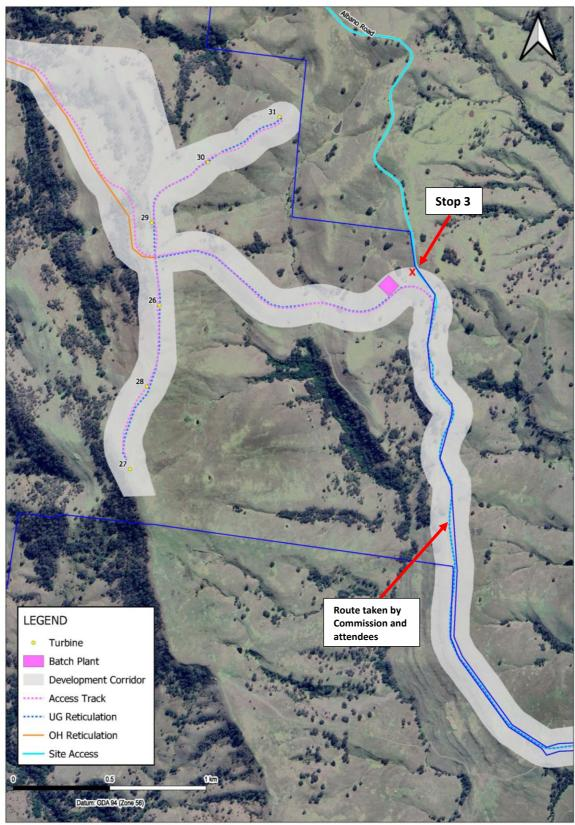


Bowmans Creek Wind Farm Site Visit - IPC

Office of the Independent Planning Commission NSW Phone (02) 9383 2100 | Fax (02) 9383 2133 Email: ipcn@ipcn.nsw.gov.au



RECORD OF SITE INSPECTION AND LOCALITY TOUR



Bowmans Creek Wind Farm - IPC Site Visit Map

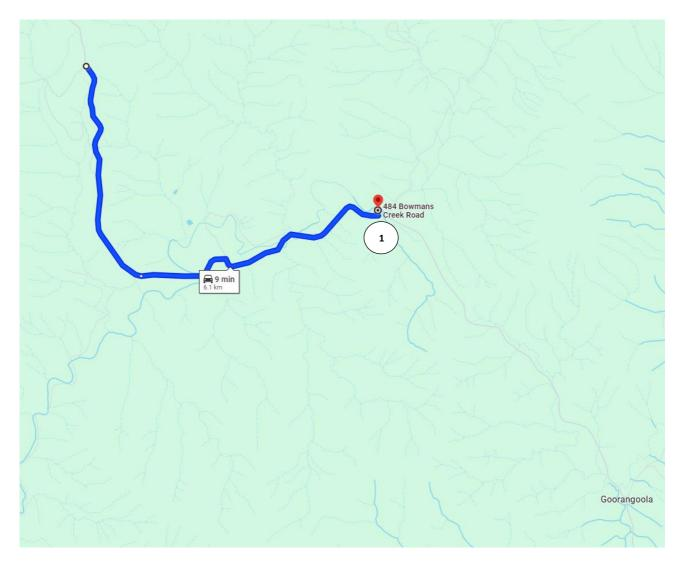
Office of the Independent Planning Commission NSW Phone (02) 9383 2100 | Fax (02) 9383 2133 Email: ipcn@ipcn.nsw.gov.au



RECORD OF SITE INSPECTION AND LOCALITY TOUR

LOCALITY TOUR MAPS

Wednesday 6 December 2023, 5.00pm-5.30pm



Blue line indicating route taken by Commission



RECORD OF SITE INSPECTION AND LOCALITY TOUR

Thursday 7 December 2023, 8.30am-12.00pm



Blue line indicating route taken by Commission



RECORD OF SITE INSPECTION AND LOCALITY TOUR

SITE INSPECTION PHOTOS

Stop 1 – Meeting point

Wednesday 6 December 2023, 2.00pm-5.00pm



Old Goorangoola Road, looking south



Intersection of Old Goorangoola Road and Bowmans Creek Road, looking north



RECORD OF SITE INSPECTION AND LOCALITY TOUR

Stop 2 – Substation and existing meteorological mast

Wednesday 6 December 2023, 2.00pm-5.00pm



View of existing meteorological mast (looking towards north-east), with indicative location of turbine 18 to immediate right of mast



View towards approximate location of substation, looking south-east



View towards approximate location of turbine 19, looking southwards



View towards approximate location of turbine 9 (at centre-left of image), looking towards south-west



RECORD OF SITE INSPECTION AND LOCALITY TOUR

Stop 3 – Batching plant location

Wednesday 6 December 2023, 2.00pm-5.00pm



View towards indicative location of batching plant, looking towards west



View of Albano Road, looking towards south



View towards approximate locations of turbines 26, 27 and 28, looking towards west



View towards approximate locations of turbines 29, 30 and 31, looking towards north-west



RECORD OF SITE INSPECTION AND LOCALITY TOUR

LOCALITY TOUR PHOTOS

Stop 1 – Receiver S17-2, 484 Bowmans Creek Road, Bowmans Creek

Wednesday 6 December 2023, 2.00pm-5.00pm



View from property towards south-west and approximate location of turbine 26



View from property towards south-east, with indicative location of turbine 8 in distance on ridgeline



View from property towards south-west



View from property towards south-east, with property driveway and front gate visible at image centre right



RECORD OF SITE INSPECTION AND LOCALITY TOUR

Stop 2 – Receiver G17-1, 816 Muscle Creek Road, Muscle Creek

Thursday 7 December 2023, 8.30pm-12.00pm



View from property towards south-east and indicative locations of turbines 64, 68, 67 and 66. Height pole set up property owners at image centre left.



Closer view from property towards south-east and indicative locations of turbines 68, 67 and 66.



View from property towards east and indicative location of turbines 69 and 70. Height pole set up by property owners at image right.



View from outside front gate of property towards approximate location of south-west turbine cluster



RECORD OF SITE INSPECTION AND LOCALITY TOUR

Stop 3 – Receiver H11-1, 1702 Sandy Creek Road, McCullys Gap

Thursday 7 December 2023, 8.30pm-12.00pm



View from property towards east and indicative locations of turbines 52, 34, 39, and 40.



View from property towards north-east and indicative locations of turbines 57 and 52.



View from property towards west, with 1785 Muscle Creek Road on other side of ridgline



View from property towards south-east and indicative locations of turbines 35, 47 and 46 (image centre left)



RECORD OF SITE INSPECTION AND LOCALITY TOUR

Stop 4 – 1662 Sandy Creek Road, McCullys Gap

Thursday 7 December 2023, 8.30pm-12.00pm



View from stop adjacent to 1662 Sandy Creek Road and approximate location of north-west turbine cluster



View from stop adjacent to 1662 Sandy Creek Road and approximate location of south-west turbine cluster



View from stop adjacent to 1662 Sandy Creek Road and approximate location of south-west turbine cluster (image centre left)



RECORD OF SITE INSPECTION AND LOCALITY TOUR

Stop 5 – 150 Studleigh Road, Davis Creek

Thursday 7 December 2023, 8.30pm-12.00pm




View from property towards south and indicative locations of turbines 12, 14, 15, 16 and 17.



View from property towards south and indicative locations of turbines 15 and 16.



View from property towards south-east.



Closer view from property towards south and indicative locations of turbines 12, 14, 15, 16 and 17.