Glanmire Solar Farm



Public Meeting Presentation – 30/11/2023

- 1. Applicant and Project outline / responsive to community concerns
- 2. Key issues:
 - i. Land use compatibility / Agricultural land / Soil classification
 - ii. Visual impacts
 - iii. Traffic and transport
 - iv. Socio-economic impacts (incl. accommodation and workforce) and community benefit
 - v. Decommissioning and rehabilitation
 - vi. Hazards and risk
 - vii. Waste management and contamination
 - viii. Energy security and grid connectivity (incl. BESS performance)
 - ix. Groundcover management
 - x. Heritage (Woodside Inn, Aboriginal cultural heritage)
 - xi. Cumulative impacts

3. DPE Assessment Report

1. About the Applicant

About Elgin Energy

Founded in 2009 Elgin Energy is a leading international independent solar and energy storage development platform. In the past fourteen years, the team has grown from the four founders to over seventy people.

Elgin delivers solar and energy storage projects from initial concept and landowner engagement through to commercial operation including project financing.

As of 2023 Elgin is operating in four markets; Australia, Ireland, the UK and Germany. Elgin Energy entered the Australian market in 2018 and is now developing projects throughout Victoria, Queensland, and New South Wales.

With a 98% success rate in securing planning permission, Elgin has obtained planning consents on more than 70 projects and delivered 21 projects (230MW) to date. 11+ GW of projects are in development across all markets. Every project developed to date has been energised or has a clear schedule to delivery.



Key Facts

Established: Active Markets: Delivered: Global Pipeline: Aus Pipeline:

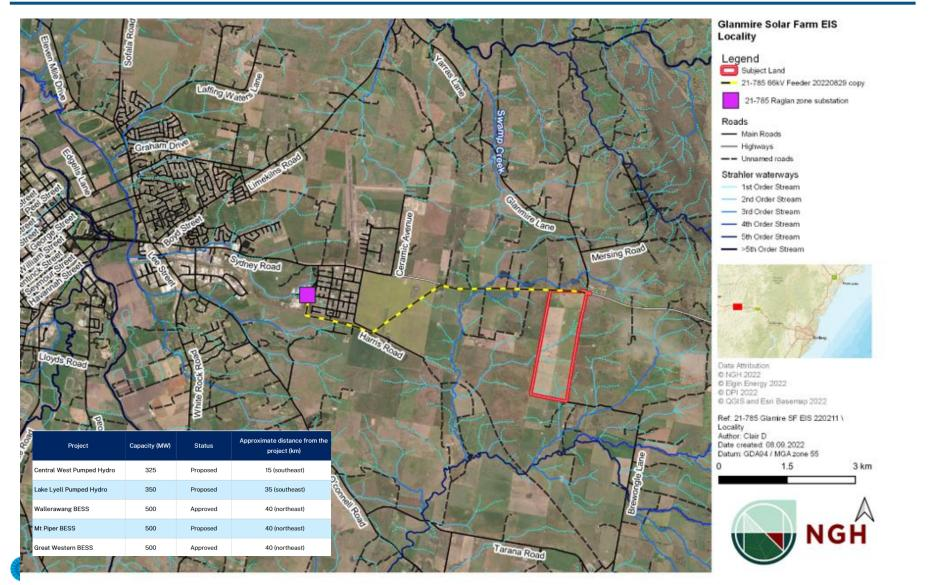
2009 UK, ROI, AUS, GER over 70 projects 11+ gigawatts (GW) 15 Projects, 4 GW Solar + BESS 4 Projects in Planning and latestage development



1. Applicant and Project outline



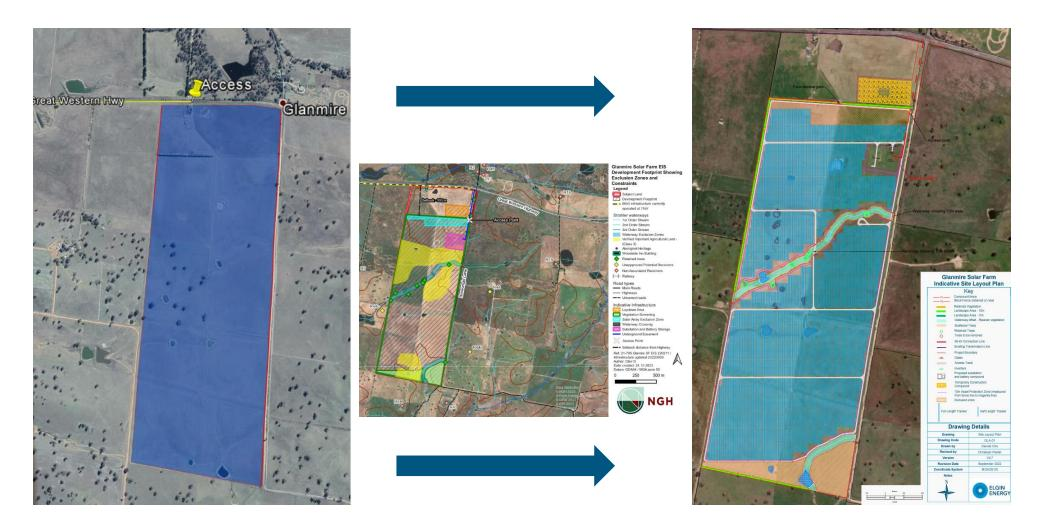
Regional setting of the Glanmire solar farm site



1. Applicant and Project Outline

Development







1. Overview of Engagement Activities

Summary

Scoping Phase

- ✓ Meeting with Bathurst Regional Council April 2020
- ✓ Community Drop-in Session 14/15 May 2021

EIS Phase

- ✓ Information stall at Bathurst show 29 30 April, 2022
- ✓ **Drop-in session at the Bathurst Memorial Entertainment Centre** 18 May, 2022
- ✓ Glanmire Action Group meeting 19 October, 2022
- ✓ Community Information Session 20 October, 2022
- ✓ Community Consultative Committee (CCC) meetings (SEARS)
 - ✓ 9 March, 2022
 - ✓ 26 April, 2022 including a site visit before the meeting
 - ✓ 17 May, 2022
 - ✓ 14 June, 2022
 - ✓ 18 October, 2022
- 2023 Ongoing Communication Website, email





Overview

- i. Land use compatibility / Agricultural land / Soil classification
- ii. Visual impacts
- iii. Traffic and transport
- iv. Socio-economic impacts (incl. accommodation and workforce) and community benefit
- v. Decommissioning and rehabilitation
- vi. Hazards and risk
- vii. Waste management and contamination
- viii. Energy security and grid connectivity (incl. BESS performance)
- ix. Groundcover management
- x. Heritage (Woodside Inn, Aboriginal cultural heritage)
- xi. Cumulative impacts

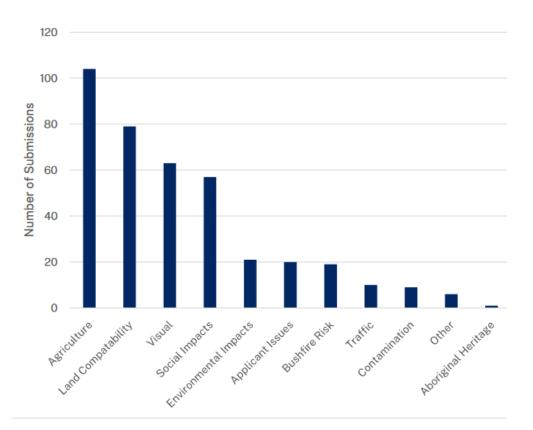


Figure 4 | Key Issues Raised in Objections





i. Land use compatibility and potential loss of agricultural land

Loss of rural land	 Long term loss limited to substation ~0.5 ha out of 186 ha site. Land capability can be retained in operation under panels and restored for tracks and cables / footings removed in decommissioning
Appropriate to RU1 zoning	 Is approvable with consent Adds diversification, drought / flood proof income stream Uses similar trades in operation: fencing, security, vegetation management, weed and pest management
Impact on agricultural economy	 Negligible – even with the permanent removal of some Class 3 land
Impact on adjacent agricultural activities	No impact on adjacent agricultural activities
Heat island effect	 Unlikely to experience any heat island effect, with perimeter planting and set backs
Land classification process	 updated assessment of land soil capability in the submission report using increase soil survey effort



i. Land use compatibility and potential loss of agricultural land











i. Land use compatibility, potential loss of agricultural land, and soil classification



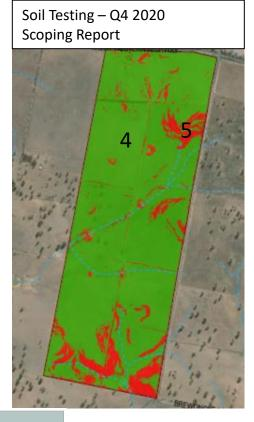
Class 1 Extremely high capability land:

Land has no limitations. No special land management practices required. Land capable of all rural land uses and land management practices.

Class 8 Extremely low capability land:

Sunshine is Power

Limitations are so severe that the land is incapable of sustaining any land use apart from nature conservation. There should be no disturbance of native vegetation.

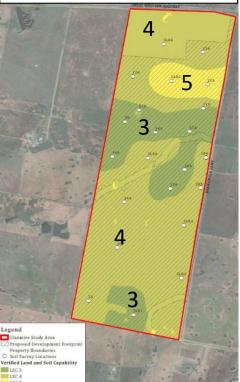


<u>Results</u>

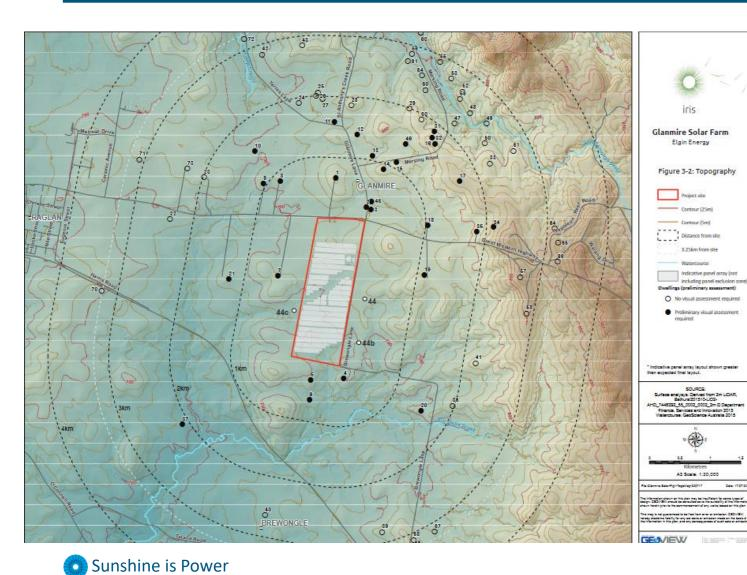
The results differ to the earlier assessment as follows: The Glanmire Solar Farm project impacts on the follow LCS classes:

- LSC class 3 = 40.6 ha (an increase of 40.6 ha and representing 22% of the Study Area).
- LSC class 4 = 132.9 ha (a decrease of 39.1 ha).
- LSC class 5 = 12.6 ha (a decrease of 1.4 ha).

Further Testing– Q3 2023 Response to DPE request



ii. Visual impacts





For residences the highest visual impacts are for :

- Unmitigated low (2 dwellings; R17 and R34) to very low (6 dwellings)
- Mitigated very low (3 dwelling; R4, R5, R7) to nil (5)

ii. Visual impacts

Great Western Highway largely shielded

- 300 m set from the northern boundary,
- Existing vegetation and supplementary plantings proposed

Highest visual impact will be along the public view point from Brewongle Lane

• Short term planting results are shown above

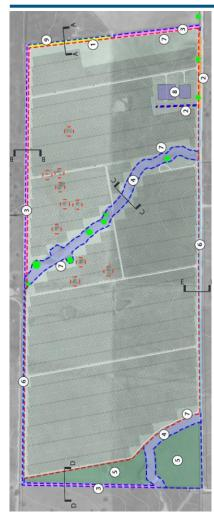








ii. Visual impacts



Zones:

- 1. Supplementary native planting
- 2. 5m native screen planting
- 3. 10m native screen planting
- 4. Supplementary riparian planting
- 5. Pasture and open woodland
- 6. Linear tree planting

Scientific Name	Common Name	Maturity	Source
Trees			
Acacia dealbata	Silver Wattle	10m	*>
Acacia implexa	Hickory Wattle	10m	>
Acacia melanoxylon	Black Wattle	10m	>
Allocasuarina littoralis	Blackwood	10m	>
Allocasuarina verticillata	Drooping Sheoak	10m	>
Shrubs			
Acacia buxifolia	Box leaf Wattle	4m	>
Acacia genistifolia	Early Wattle	3m	>
Acacia rubida	Red Stem Wattle	5m	*
Bursaria spinosa	Blackthorn	5m	>
Callistemon citrinus	Crimson Bottlebrush	3m	>
Coprosma quadrifida	Prickly Currant-bush	2-4m	>
Daviesia latifolia	Bitter Pea	3m	>
Dodonea viscosa	Hop Bush	4m	>
Hakea dactyloides	Finger Hakea	3m	>

Mountain Teatree

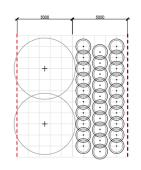
Tea Tre

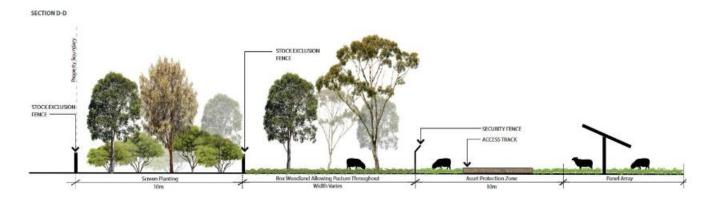
Height at

Plant Species List

ptospermum grandifoliun?

Leptospermum obovatum









iii. Traffic and transport

- The State road network has sufficient capacity to accommodate construction traffic of projects that are approved and not yet constructed, as well as those currently under assessment and proposed.
- The project would not result in significant impacts on road network capacity, efficiency or safety
- Key mitigation includes:
 - Road upgrades between the Great Western Highway and the site access from Brewongle Lane sealing about 300m
 - Traffic Management Plan to manage:
 - Number and size of vehicles
 - Scheduling
 - Driver conduct protocols
 - Manage cumulative interactions (the McPhillamys Gold project was identified)
 - Provide for dilapidation surveys and repair of any damage caused by the project





iv. Socio-economic impacts

Community fund and contribution to assets	 Annual payment of \$18,000 for the life of the project (consistent with the upper limit of \$300 per megawatt per annum) Sealing of 300m of brewongle lane will improve safety and dust at this intersection
Economic stimulus	 Up to 150 workers would be required over the 12-month construction period. Flow on stimulus to local services expected Broader benefits to the State through an injection of \$152 million in capital investment into the NSW economy.
Accommodation and Employment Strategy	 Prioritize employment of local workers Ensure there is sufficient accommodation for the workforce associated with the project Consider cumulative impacts with other projects in the area Both ensures the benefits of the project are spread to the local community and manages impacts
Other social impacts	 Hazards and risks – discussed below Land values and insurance – both are addressed by ensuring the project has low impact on neighbours and is well managed in all phases of the Project's life, as demonstrated



v. Decommissioning and rehabilitation

Security / bond	 Commercial agreement with landowner Conditions require timing and degree of infrastructure removal Value of assets a further security (constituent materials include steel, copper, glass, rare minerals) 		
Rehabilitation	 Base line provided by high soil survey effort Most of the site will be shaded rather than have soil disturbance Construction and operational commitments include: 3 months to restore post construction ground cover Maintain 70% ground cover through operation Decommissioning commitments regarding soil and infrastructure 		
Permanent impacts	 Overall soil disturbance is estimated as 4% of the site. The Essential Energy substation area will be subdivided and accounts for 0.5 ha of the 186 ha development footprint Tracks and other infrastructure (ie tanks) may be retained by land owner Cabling more than 1m deep may be left (more impact to remove than leave in place) 		



vi. Hazards and risks



- A potential hazard relevant to the project is that of a battery fire
- Risks of battery fire can be managed in design by providing minimum separation distance between BESS containers, asset protection zones, and use of non-combustible materials
- Bushfire risks can be suitably controlled through the implementation of standard fire management procedures
- Agency advice has been incorporated into the Fire safety study, Emergency response plan
- The project would comply with Planning for Bushfire Protection, regarding asset management zones and access around the site to ensure defensible space for fire fighting.





vii. Waste management and contamination

Waste streams	 The use of the required resources is considered reasonable in light of the bein of offsetting fossil fuel electricity generation. Wastes can be minimized in accordance with statutory requirements 	
Reused / recycle	 Solar panels and mounting system. Metals from posts, cabling, fencing. Buildings and equipment such as the inverters, transformers and similar components would be removed for resale or reuse, or for recycling as scrap. CSIRO is confident that lithium-ion batteries are highly recyclable would be used to manufacture new batteries in the future, as the demand for these batteries increases (CSIRO, 2019). 	
Contamination	 Risk of panel breakage is low (0.04%) BESS risks include release of electrolyte (liquid/ vented gas) from the battery cell, coolant leak and refrigerant leaks. The likelihood rating for these events resulting in consequences with controls in place was concluded as very unlikely. Management protocols are considered. Overall risk of contamination is considered negligible and no effects on human health have been identified. 	



viii. Energy security and grid connectivity (including BESS performance)

Augmentation of the existing 11kV line for 7.5km

- Low risk, demonstrated by the EIS's risk assessment, specifically heritage and biodiversity were investigated
- Also aviation and visual impacts
- Concern regarding height of lines impacting harvesting machinery may be improved

Grid connectivity

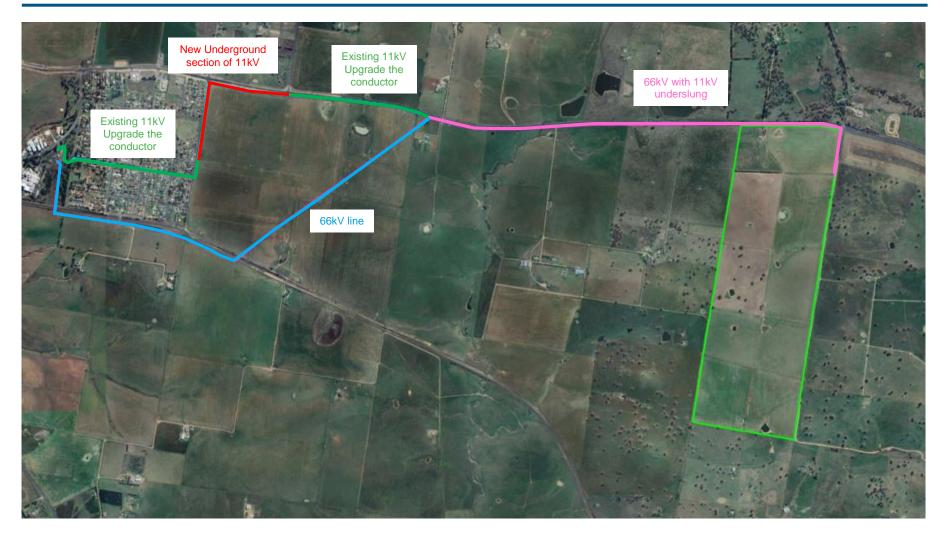
- Connection into the existing Raglan 11/66kV substation which has existing capacity to connect
- Existing powerline operating at 11kV will be upgraded to its initial design capacity of 66kV
- Secondary 11kV line to be upgraded

BESS performance

- Approximately 60MW/120MWh
- Plays an important part of NSW's transition away from coal-fired energy, towards renewable energy
- Allows storage of renewable energy during periods of abundant generation/low energy demand for export into the grid during periods of high demand
- Provides a fast injection of energy, or fast reduction of energy, to maintain the frequency of the system within the normal operating band



viii. Energy security and grid connectivity (including BESS performance)





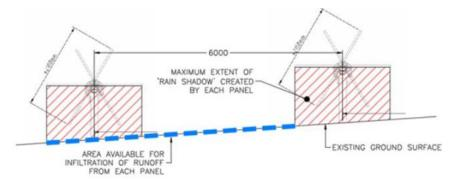
ix. Ground cover management

Advantages to lessening agricultural practices over the life of the Project;

- Less soil disturbance to soil structure from cropping and harvesting activities.
- Less grazing intensity, specific triggers used to ensure a perennial cover is maintained as far as practical.
- Shading and microclimate effects likely to enhance soil moisture and reduce compaction, under the arrays, in comparison to agricultural use

S3 A Groundcover Management Plan would be developed in consultation with an agronomist and to ensure final land use includes perennial grass cover establishment across the site as soon as practicable after construction and maintained throughout the operation phase. The plan would cover:

- Soil handling, restoration and preparation requirements.
- Plant Species election.
- Soil preparation.
- Establishment techniques.
- Maintenance and monitoring requirements.
- Perennial groundcover targets, indicators, condition monitoring, reporting and evaluation arrangements – i.e. A target of 70% live grass cover would apply to protect soils, landscape function and water quality. Additional measures would be implemented where practical when live grass cover falls below 70%. Grass cover would be monitored on a fortnightly basis using an accepted methodology.
- Contingency measures to respond to declining soil or groundcover condition. I.e., any grazing stock would be removed from the site when cover falls below the target of 70% live ground cover.
- Identification of baseline conditions for rehabilitation following decommissioning.
- · Preserve the native composition as much as possible.









x. Heritage (Woodside Inn, Aboriginal cultural heritage)

Historic heritage

Woodside" (formerly the Woodside Inn) is a cottage located at the northern end of the site that was constructed between 1850 and 1860. It is listed as locally significant under the Bathurst LEP and Council raised it in its submission.

The operational area of the solar farm would be located a minimum of 300 m from Woodside. The onsite buildings (site office, storage shed and amenities building) would be located within the area identified for the substation and BESS about 600 metres from the 'Woodside Inn'. Due to the existing intervening vegetation and landform, there is unlikely to be a view from this location that would result in an adverse visual impact of any significance.

The proposed vegetation screening along the northern boundary of the site would also provide screening of views towards this area of the site.

The vegetation (existing and proposed) will screen the view of the solar array from the road and ensure the environmental context of Woodside Inn building remains intact. This will ensure no loss of heritage value to the Woodside Inn building.

Aboriginal heritage

Surveys identified two Aboriginal sites; a culturally modified tree within the riparian corridor which would be avoided and an isolated artefact within the development footprint of low significance. In agreement with RAPs, this will be relocated to the riparian area and also avoided from further impacts.

Heritage NSW confirmed they agreed with the management recommendations

outlined in Aboriginal Cultural Heritage Assessment Report and had no concerns.

Sunshine is Power



xi. Cumulative Impacts

Project	Capacity (MW)	Status	Approximate distance from the project (km)
Central West Pumped Hydro	325	Proposed	15 (southeast)
Lake Lyell Pumped Hydro	350	Proposed	35 (southeast)
Wallerawang BESS	500	Approved	40 (northeast)
Mt Piper BESS	500	Proposed	40 (northeast)
Great Western BESS	500	Approved	40 (northeast)



3. DPE Assessment Report

Summary



The key assessment issues identified for the project are energy transition, land use compatibility and visual amenity

The site has:

 Good solar resources, available capacity on the existing electricity network and is consistent with the Department's revised Large-Scale Solar Energy Guideline in terms of site suitability criteria.

The Project is:

 Consistent with the Commonwealth's Renewable Energy Target and NSW's Climate Change Policy Framework and the Net Zero Plan Stage 1: 2020 – 2030.

The Project would:

 Contribute 60 MW of renewable energy to the National Electricity Market, powering approximately 23,000 homes and saving over 127,150 tonnes of greenhouse gas emissions per year.

The development footprint:

 Has been designed to avoid site constraints such as items of heritage value, watercourses, native vegetation, and limit visual impact.

The inherent agricultural capability of the land:

• Would not be affected, the overall agricultural productivity of the region would not be significantly reduced.

Visual impacts:

 Would be nil to low impact at all residences, due to distance, topography and the extent of intervening vegetation along the project boundary, and Elgin's proposed screen planting.

Flow on benefits:

 Include up to 150 construction jobs, \$18,000 per annum contributions to Council for the life of the project, broader benefits to the State through an injection of \$152 million in capital investment into the NSW economy.

3. DPE Assessment Report

Conditions





Landscape management plan



Ground cover management plan / Soil and water management plan / Rehabillation plan



Traffic managment plan

- Vegetation Buffer
- Land Management
- Decommissioning and Rehabilitation
- Traffic Management Plan
- Biodiversity Management Plan
- Cultural Heritage Management Plan



Biodiversity managment plan / Aboriginal heritage cultural management plan



